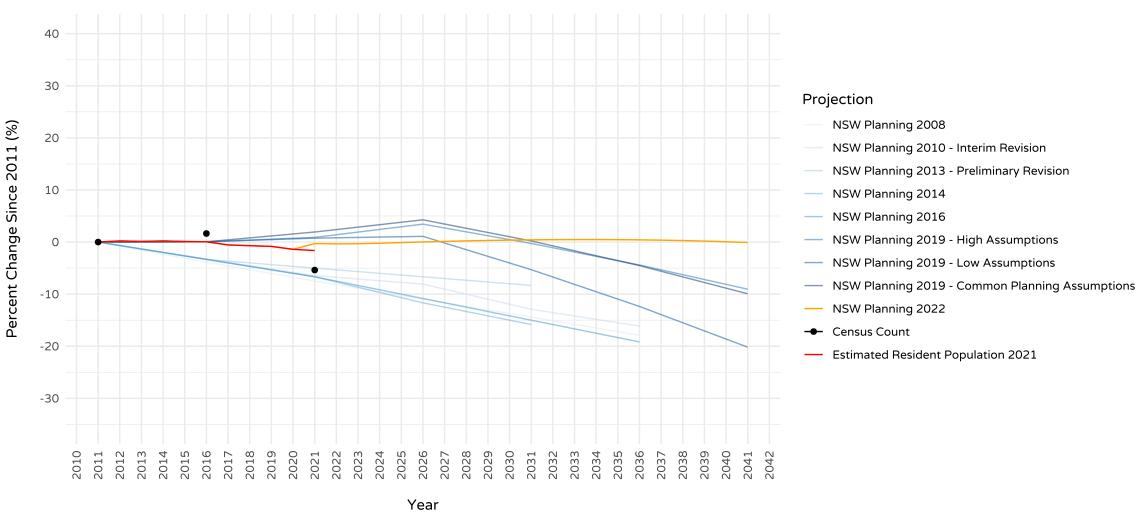
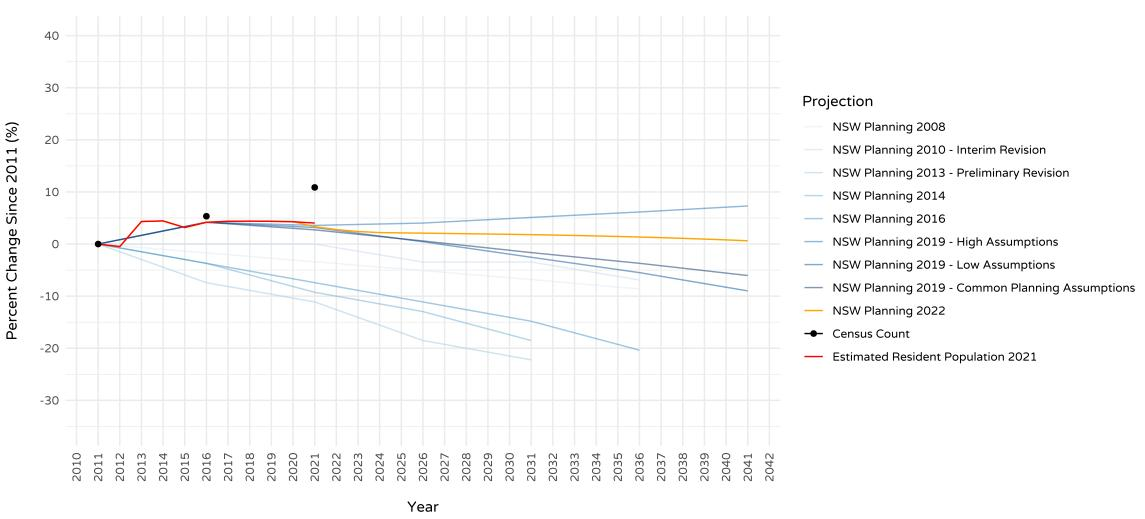


Riverina Population Comparisons – Percent Change Since 2011

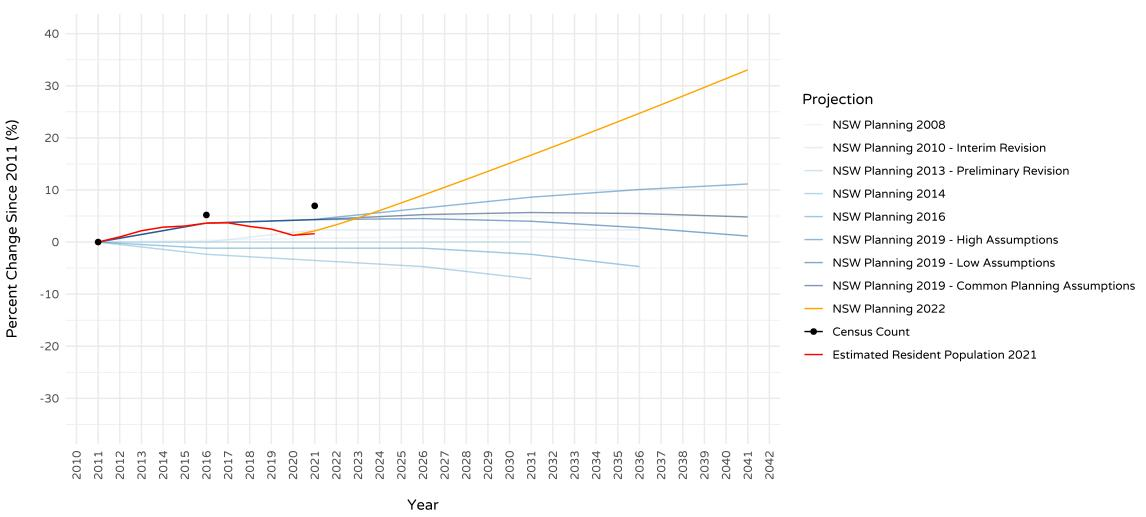
Data sourced from: Australian Bureau of Statistics 2021 Census and Estimated resident Population as well as current and historic population projections from NSW Department of Planning and Environment



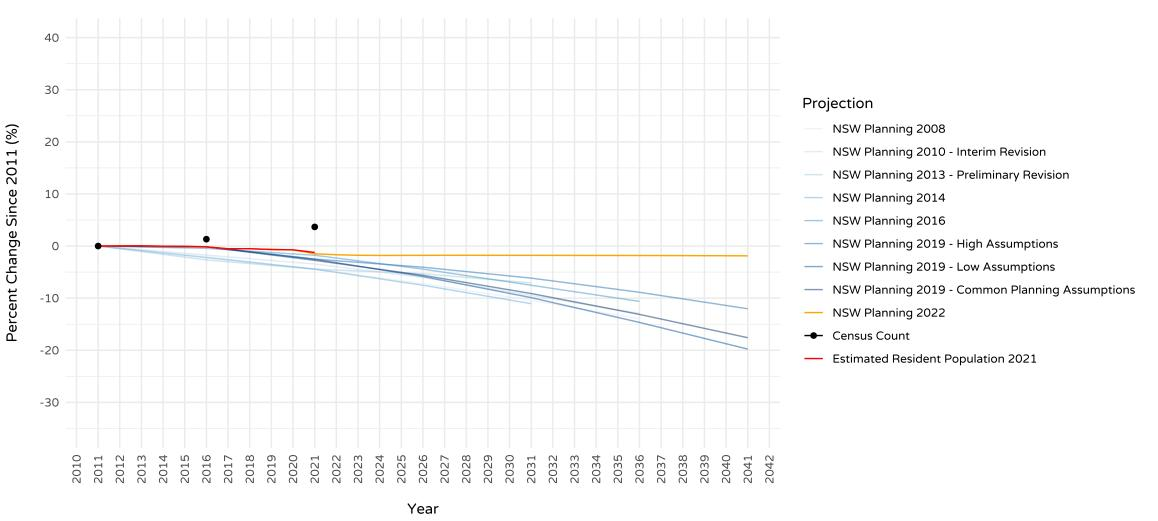
Bland NSW Population Projections, ERP and Census Count



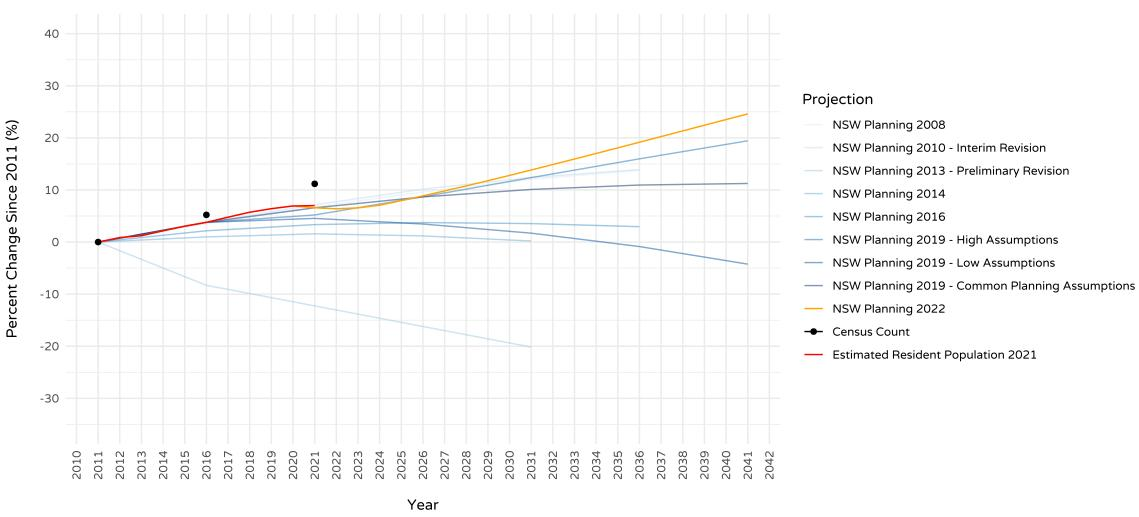
Carrathool NSW Population Projections, ERP and Census Count



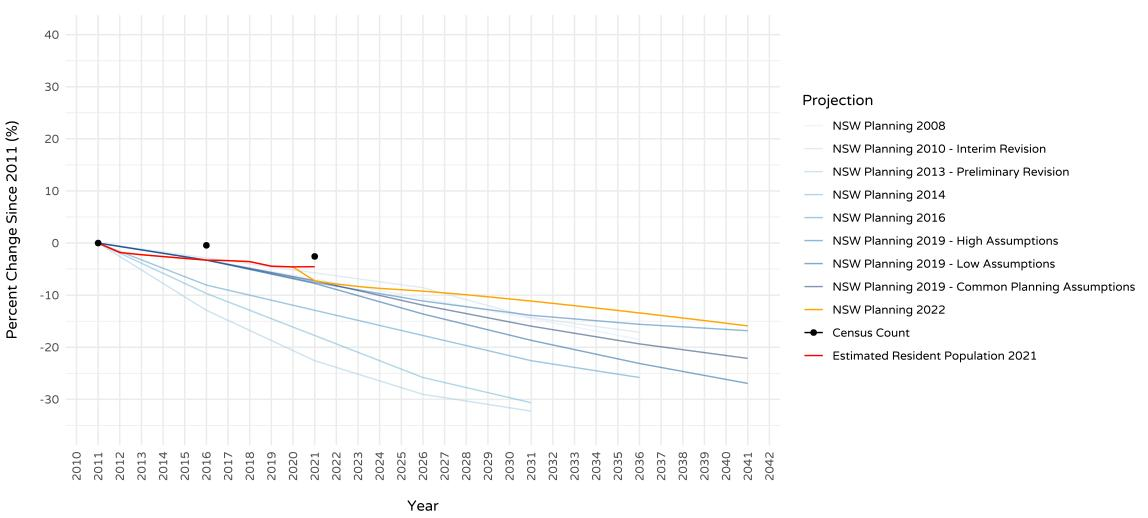
Coolamon NSW Population Projections, ERP and Census Count



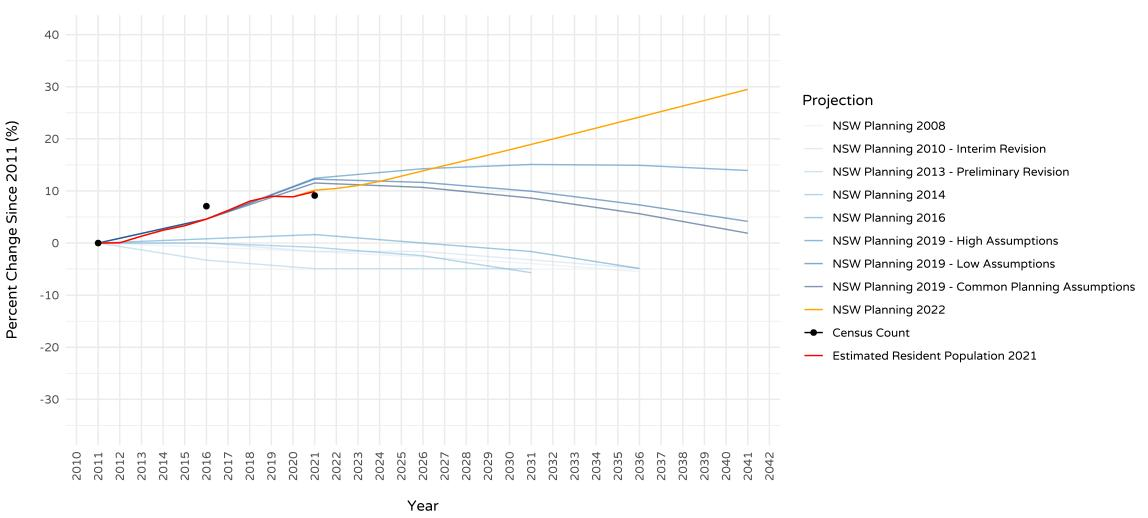
Cootamundra-Gundagai Regional NSW Population Projections, ERP and Census Count



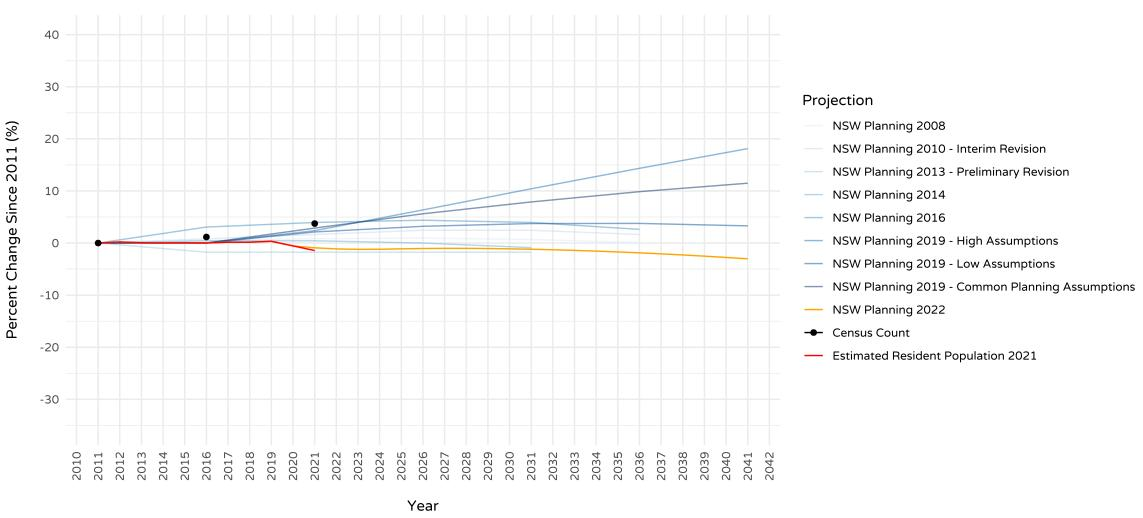
Griffith NSW Population Projections, ERP and Census Count



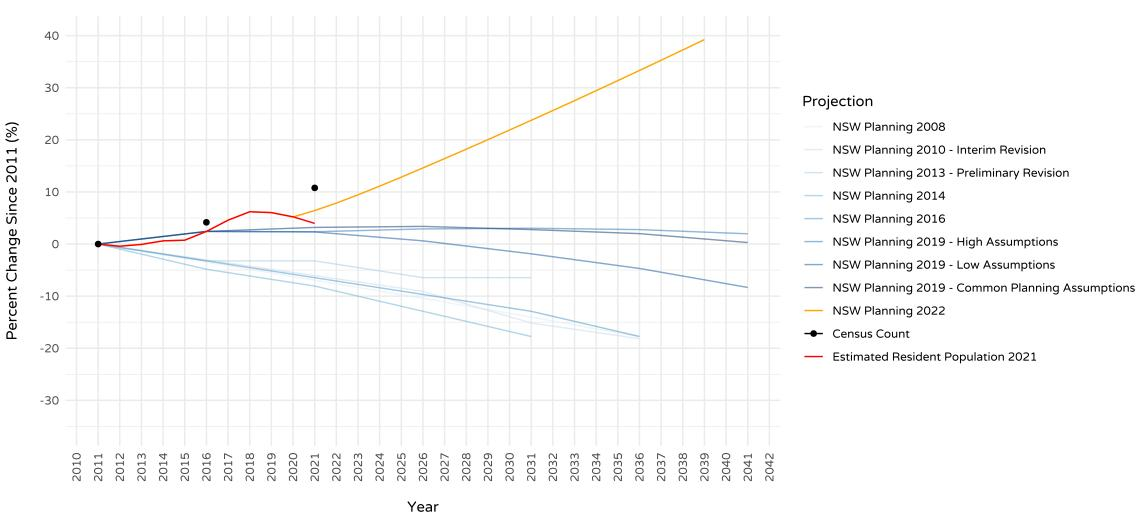
Hay NSW Population Projections, ERP and Census Count



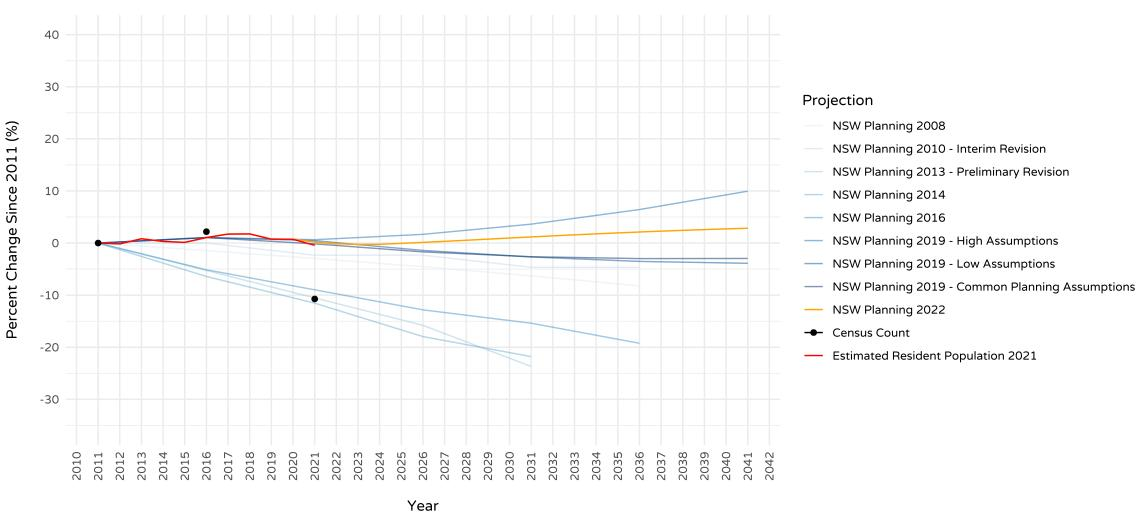
Junee NSW Population Projections, ERP and Census Count



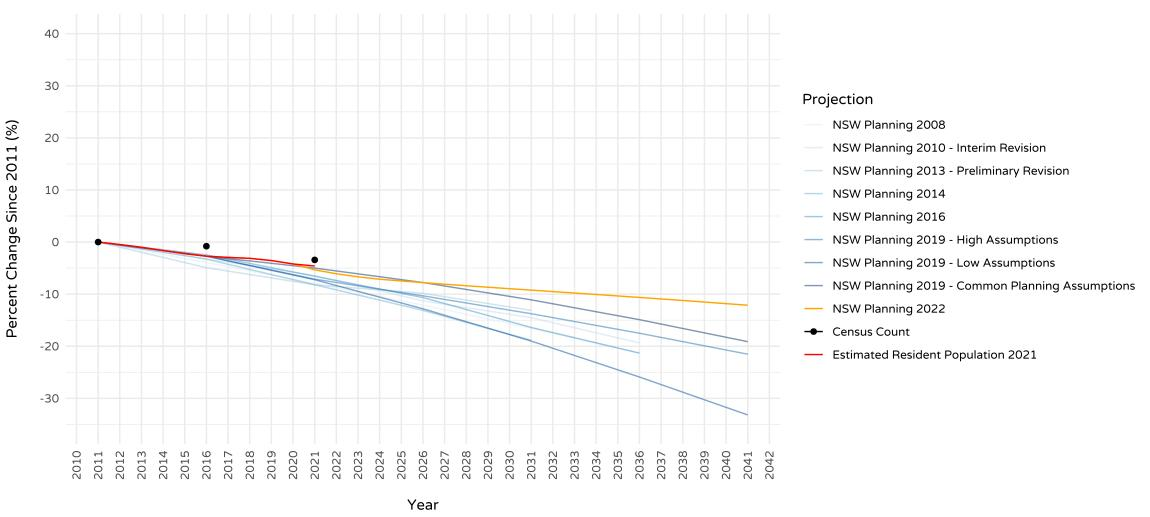
Leeton NSW Population Projections, ERP and Census Count



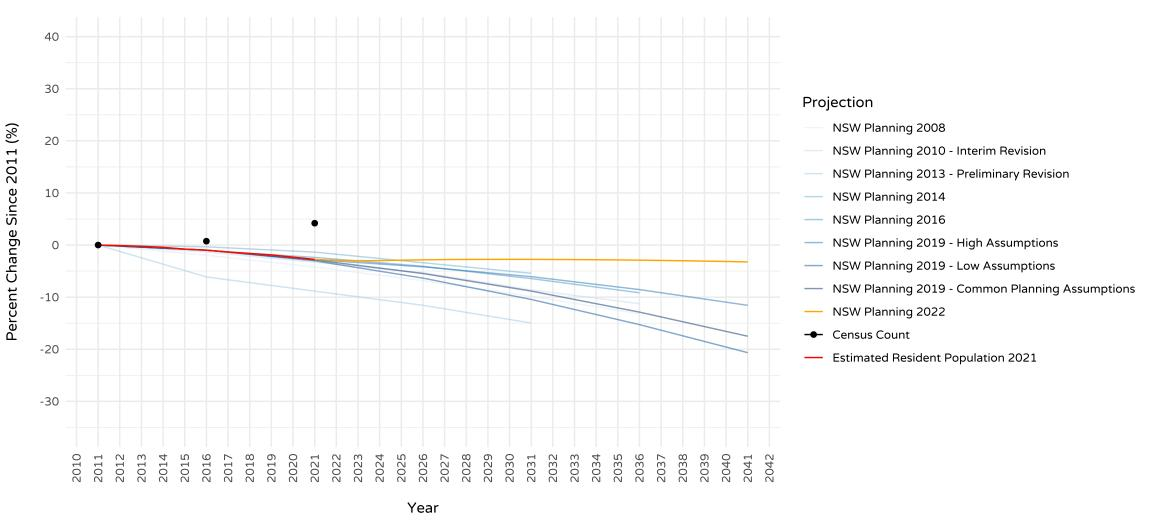
Lockhart NSW Population Projections, ERP and Census Count



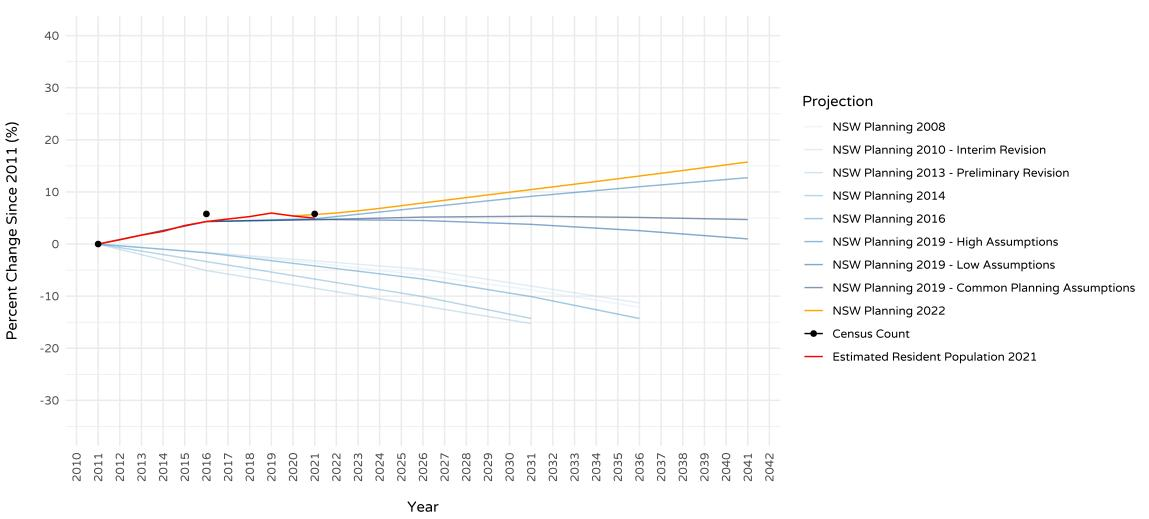
Murrumbidgee NSW Population Projections, ERP and Census Count



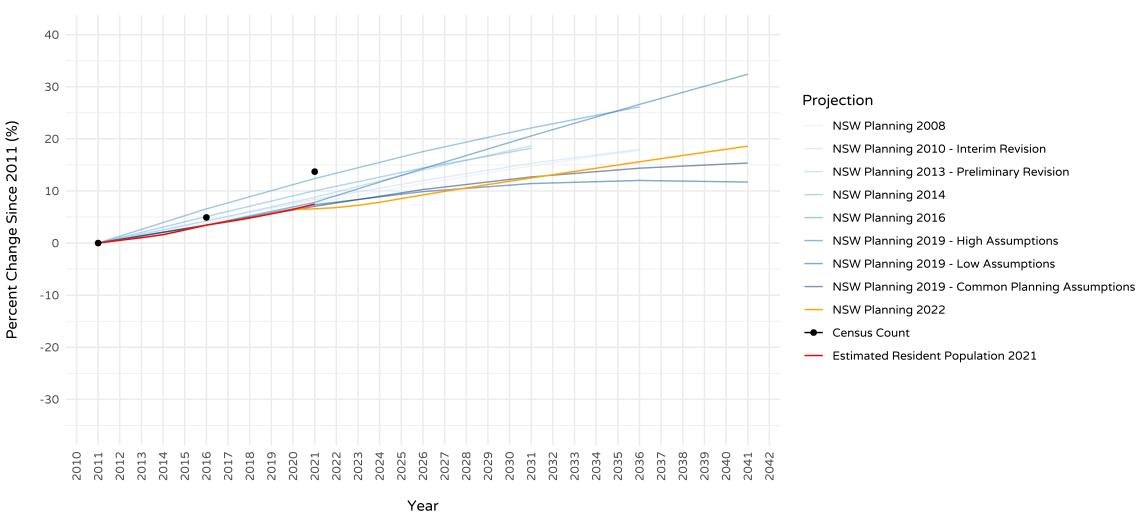
Narrandera NSW Population Projections, ERP and Census Count



Snowy Valleys NSW Population Projections, ERP and Census Count



Temora NSW Population Projections, ERP and Census Count



Wagga Wagga NSW Population Projections, ERP and Census Count